Appendices

Appendix A: 2017 Flood Damage Assessment

DAMAGE ASSESSMENT 2017 FLOOD EVENT





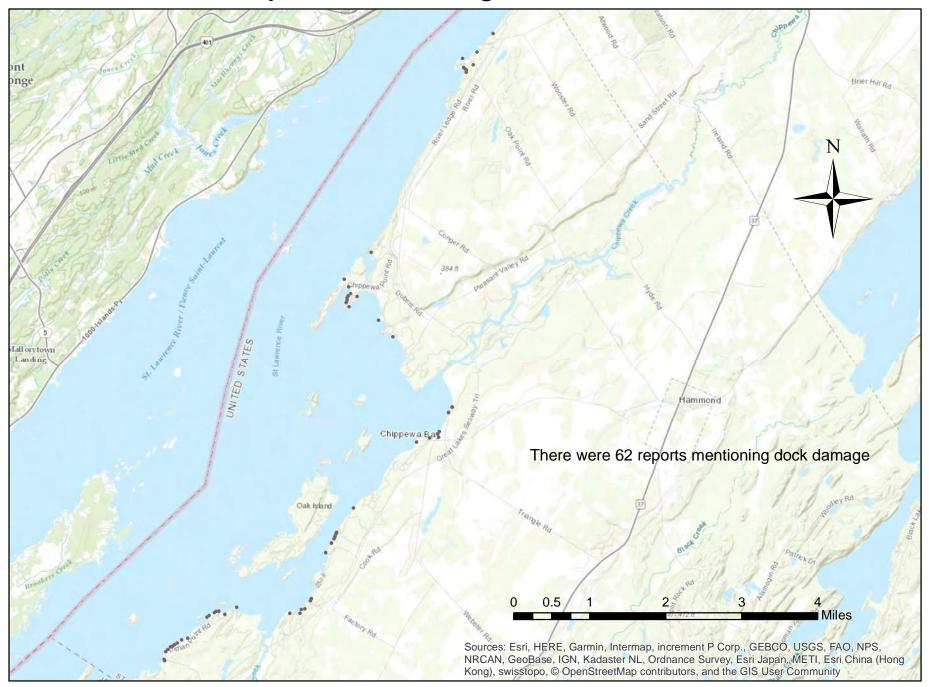


IJC VIDEO: https://vimeo.com/275669603

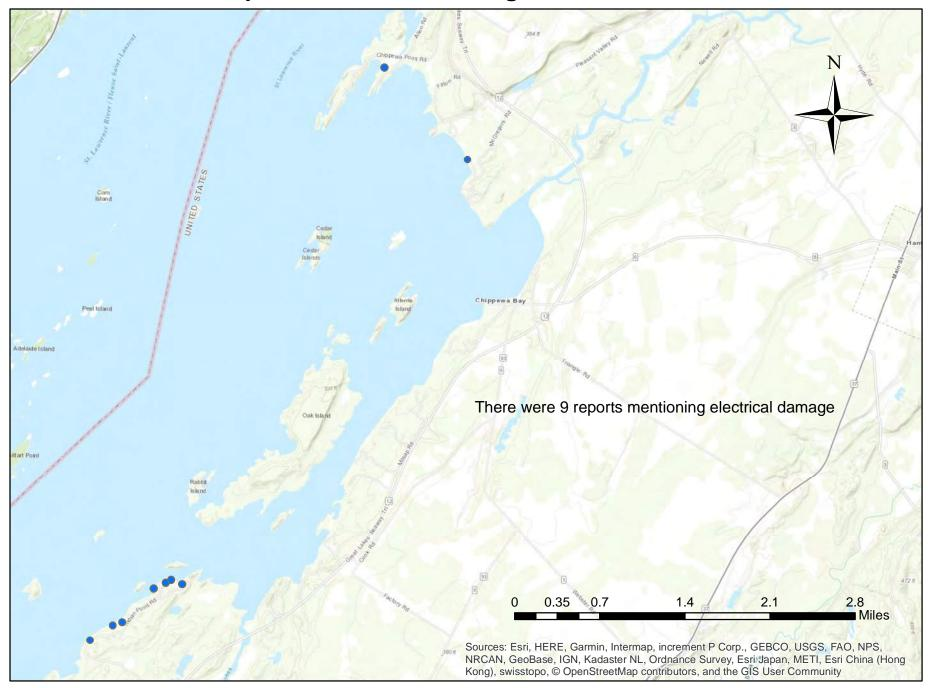
N UNITED STATES town ins There were 16 reports mentioning boathouse damage Chippewa E Oak Island Miles Sources: Esri, HERE, Garmin, Intermap, increment P Corp., GEBCO, USGS, FAO, NPS, NRCAN, GeoBase, IGN, Kadaster NL, Ordnance Survey, Esri Japan, METI, Esri China (Hong Kong), swisstopo, © OpenStreetMap contributors, and the GIS User Community

Reported Boathouse Damage 2017- Hammond

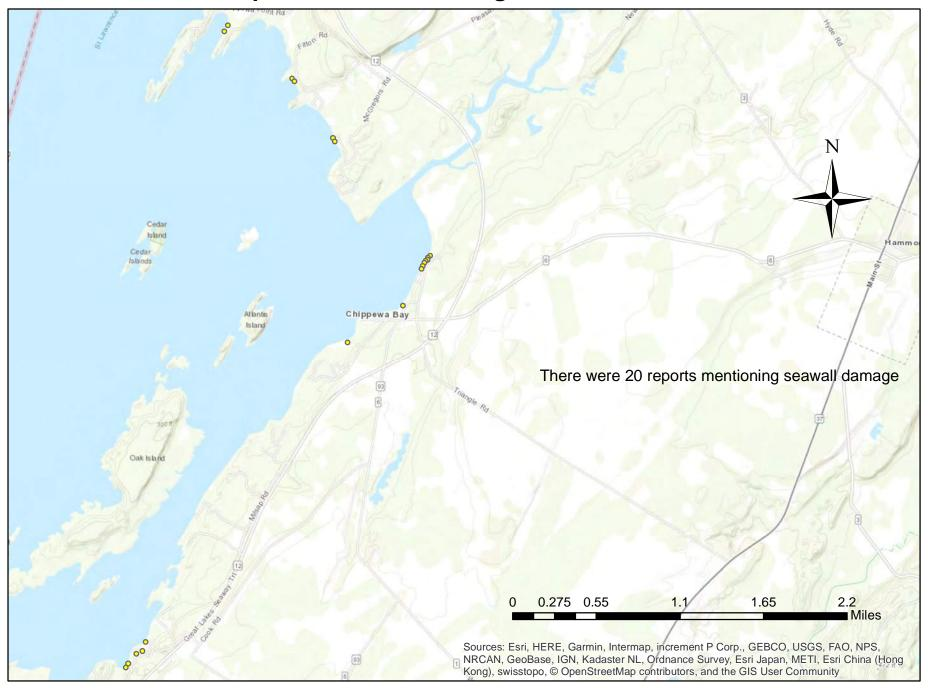
Reported Dock Damage 2017- Hammond



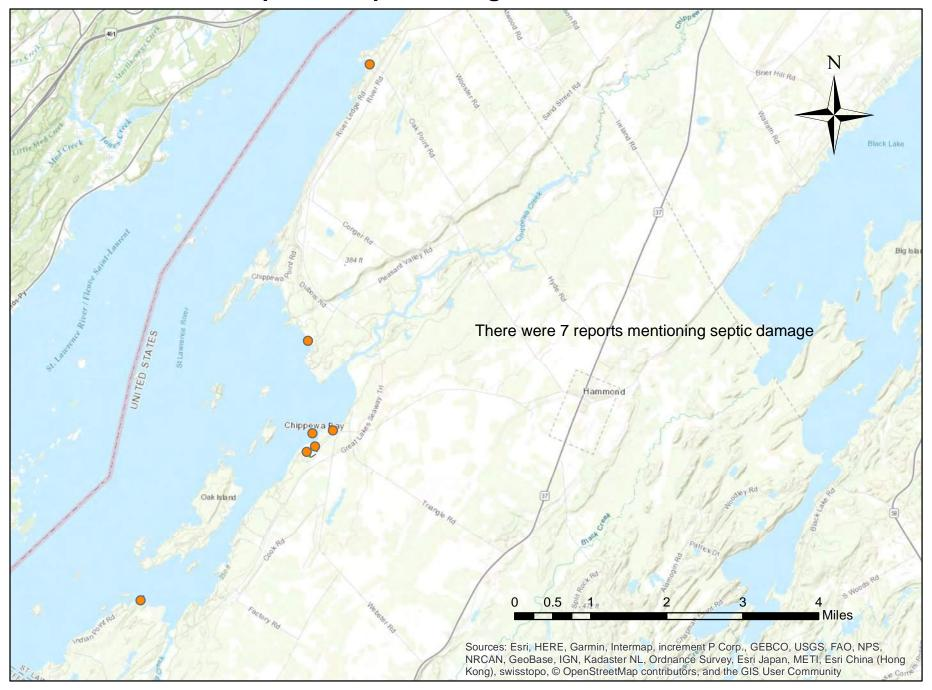
Reported Electrical Damage 2017- Hammond



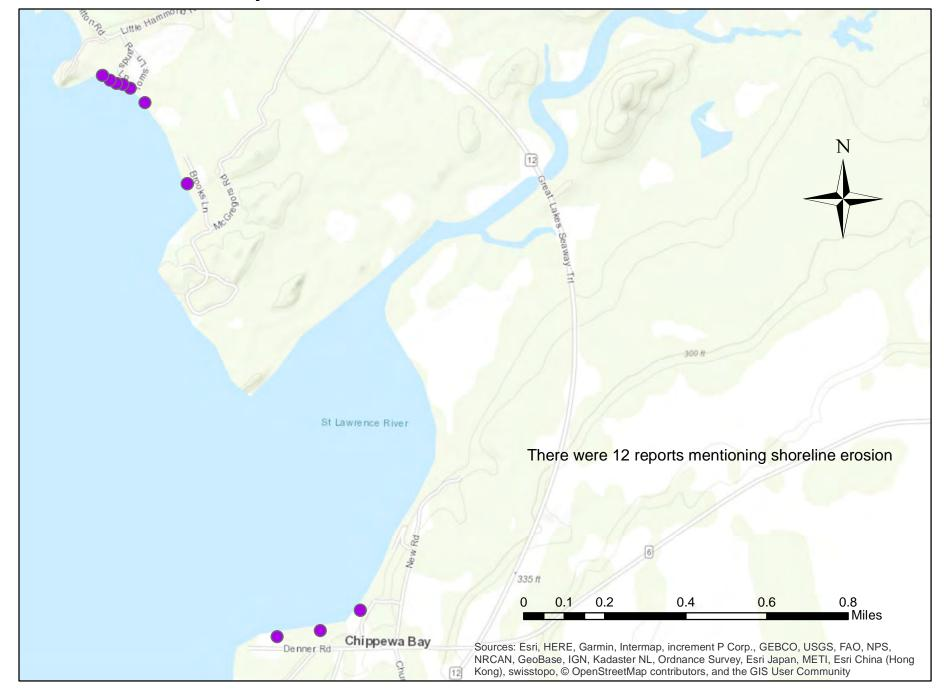
Reported Seawall Damage 2017- Hammond



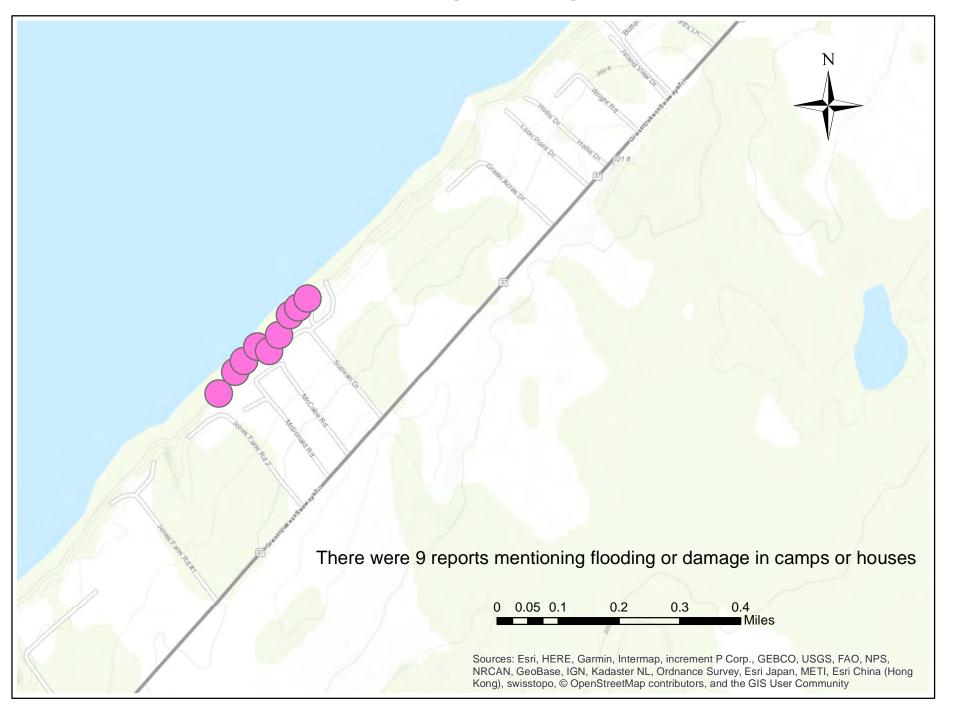
Reported Septic Damage 2017- Hammond



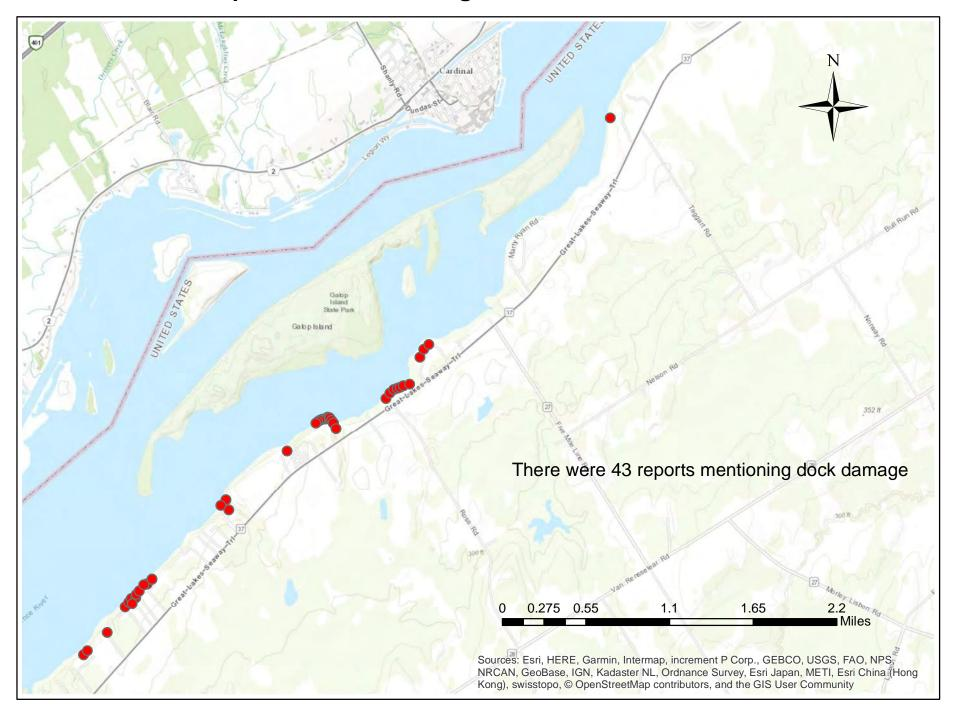
Reported Shoreline Erosion 2017- Hammond



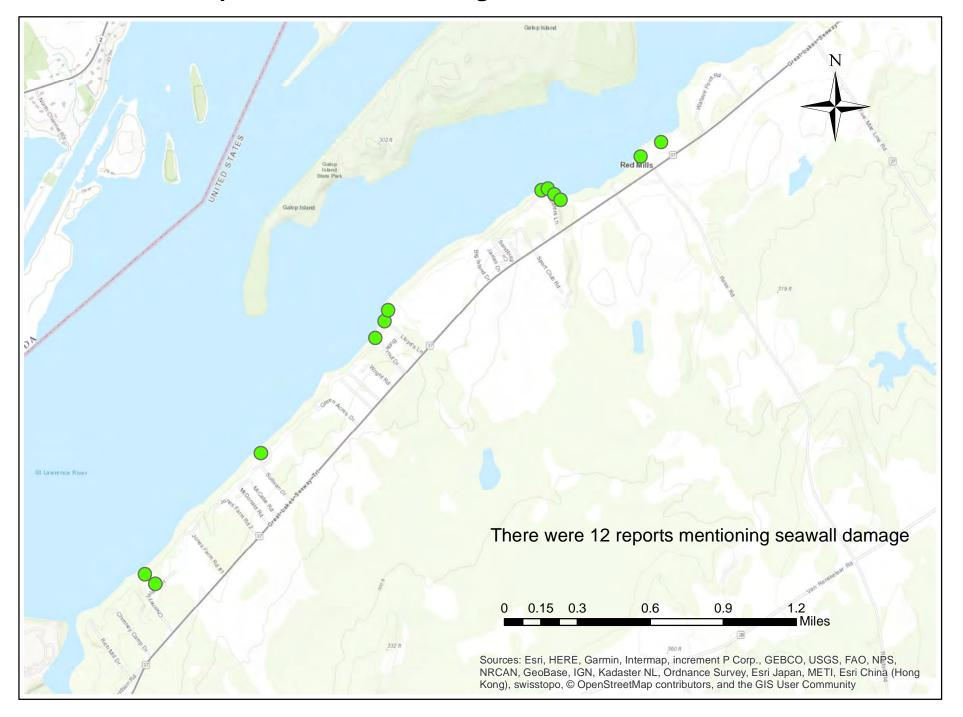
Reports of Camp/House Flooding or Damage 2017- Town of Lisbon



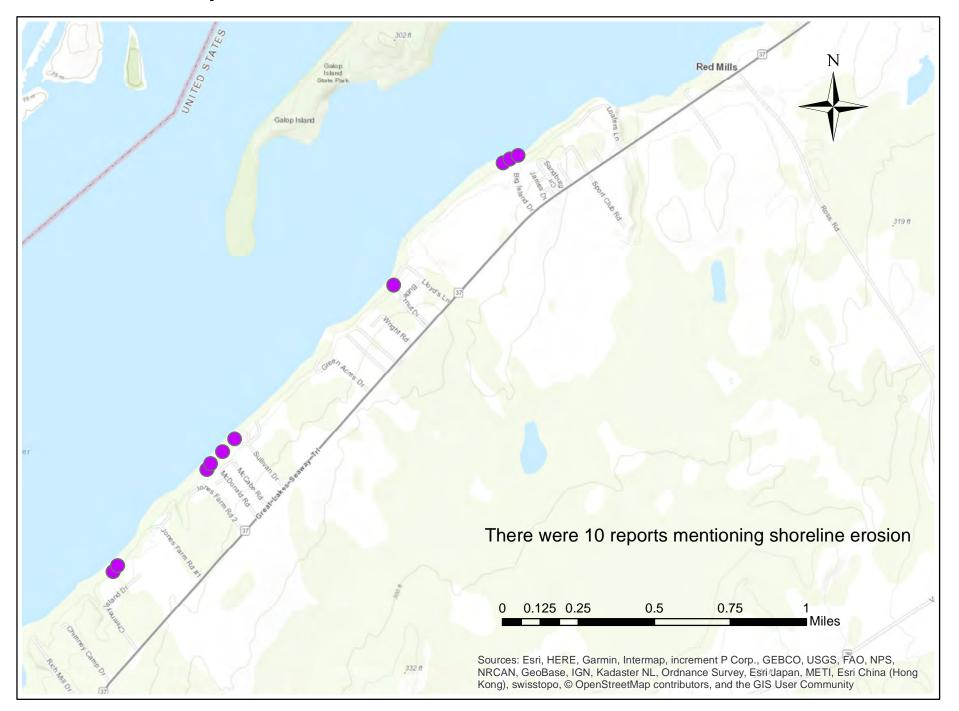
Reports of Dock Damage 2017- Town of Lisbon



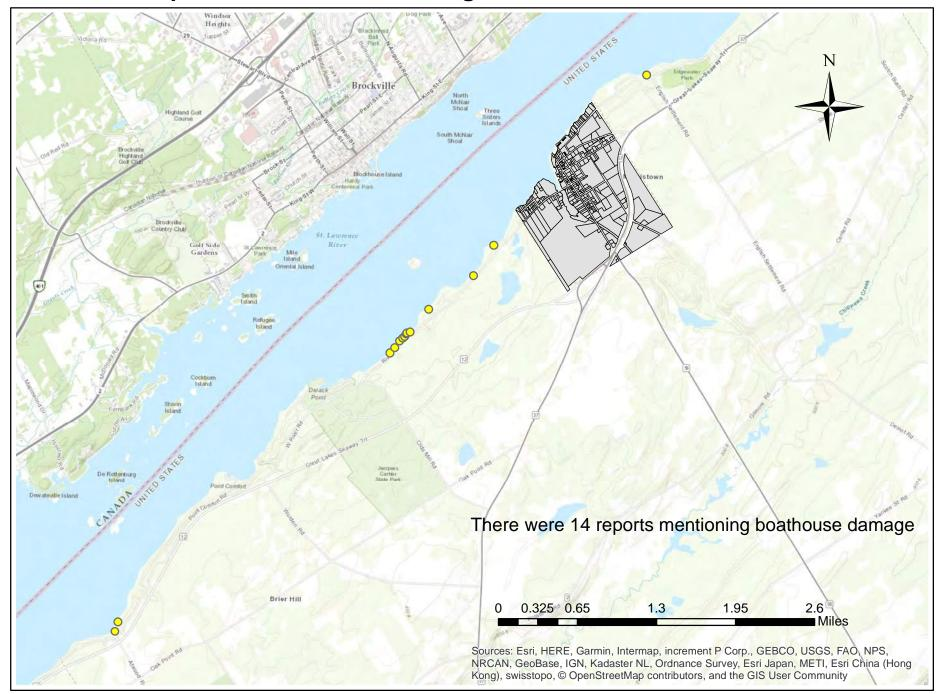
Reports of Seawall Damage 2017- Town of Lisbon



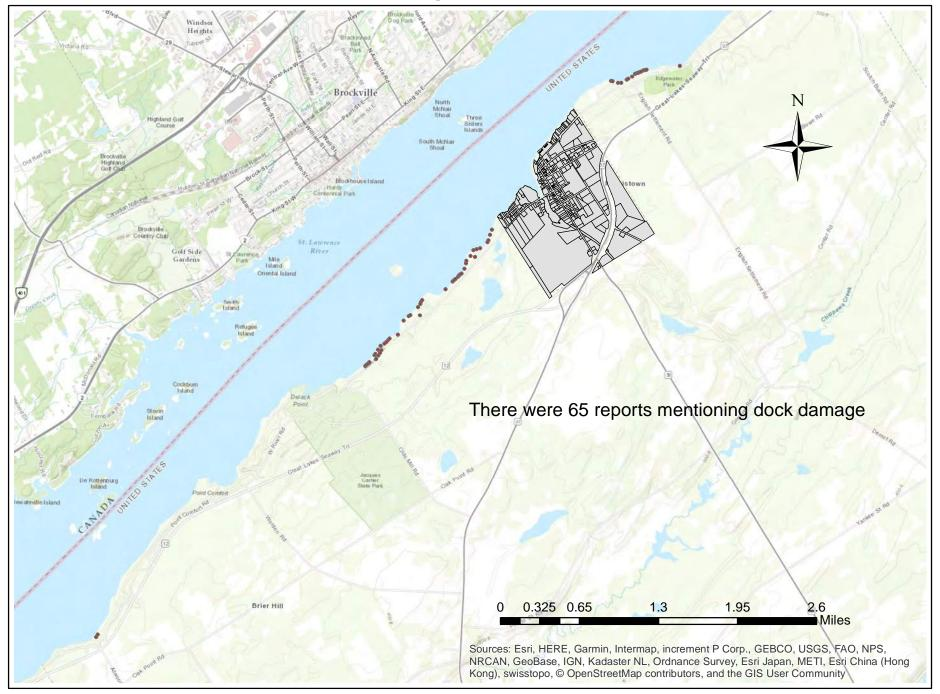
Reports of Shoreline Erosion 2017- Town of Lisbon



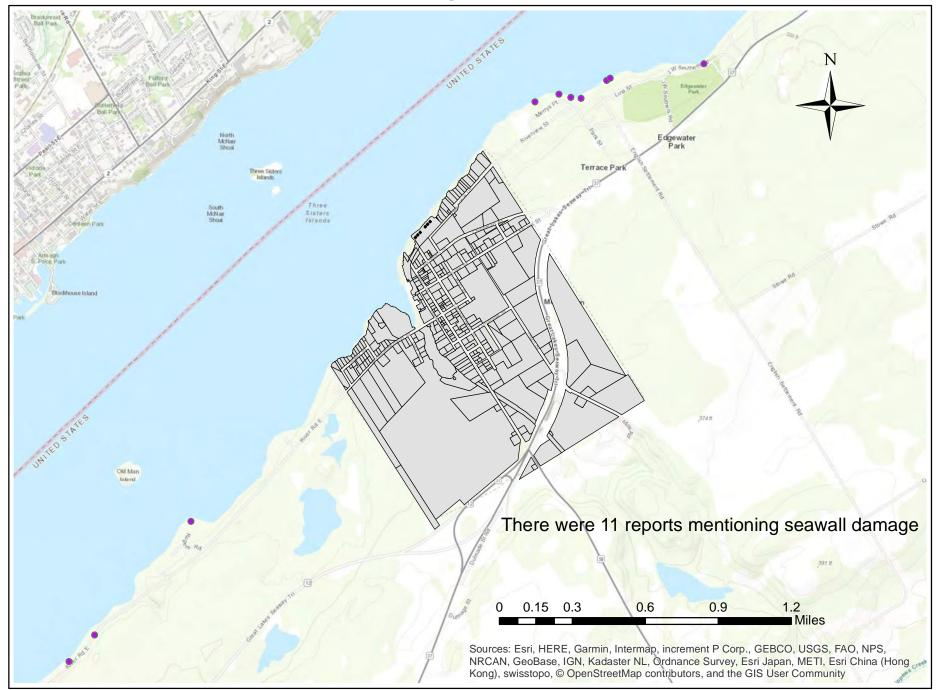
Reports of Boathouse Damage 2017- Town of Morristown



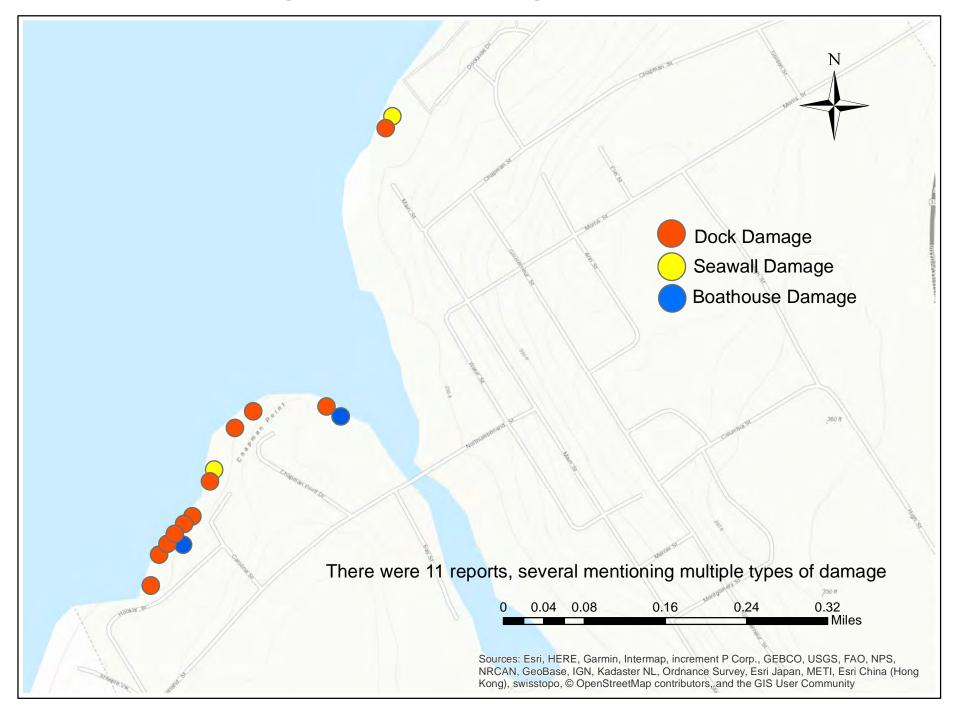
Reports of Dock Damage 2017- Town of Morristown



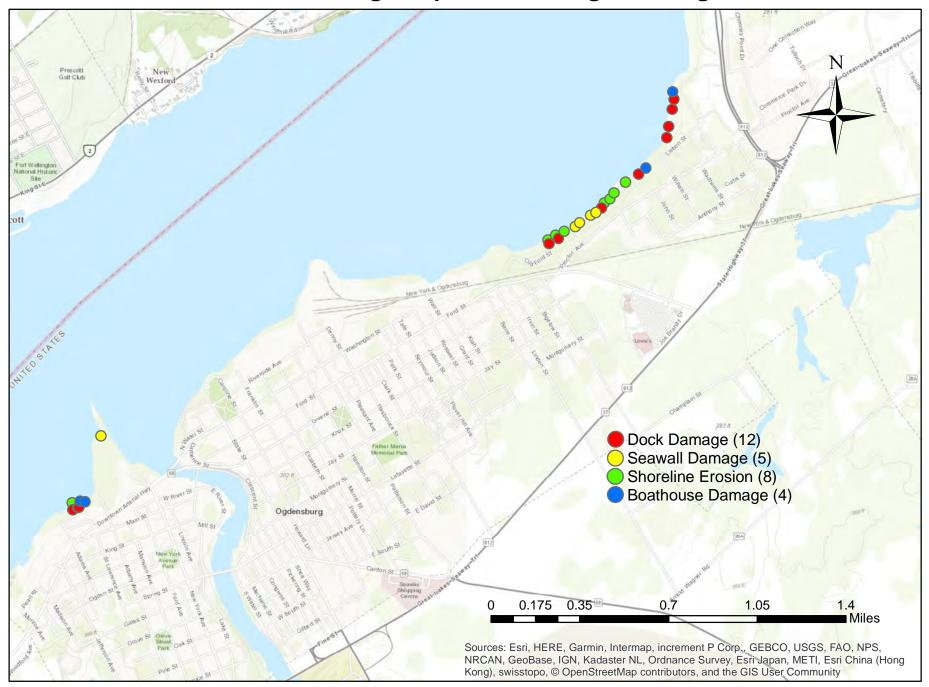
Reports of Seawall Damage 2017- Town of Morristown



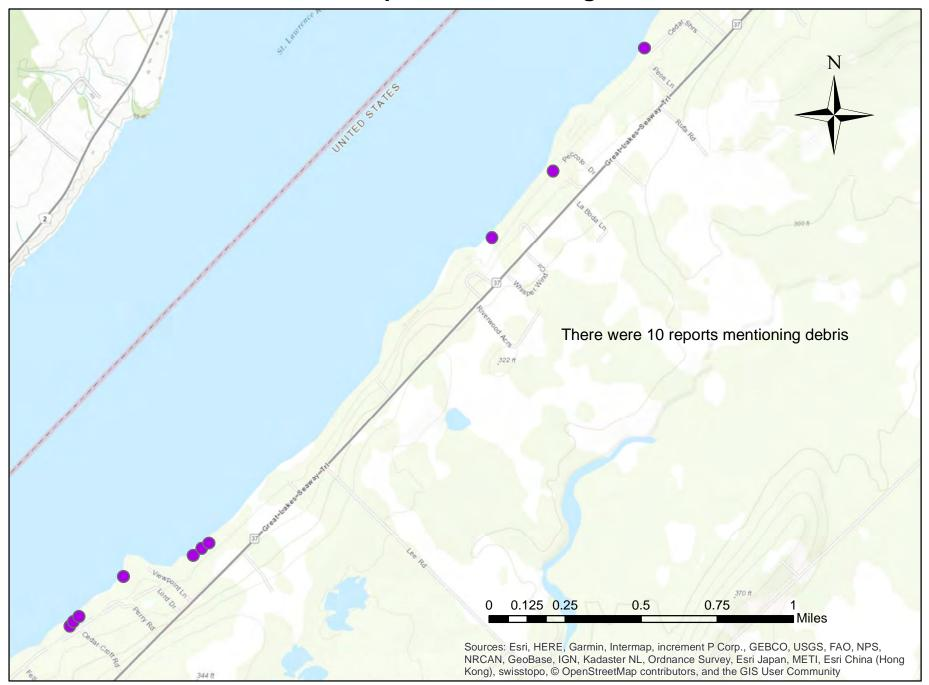
Damage Reports 2017- Village of Morristown



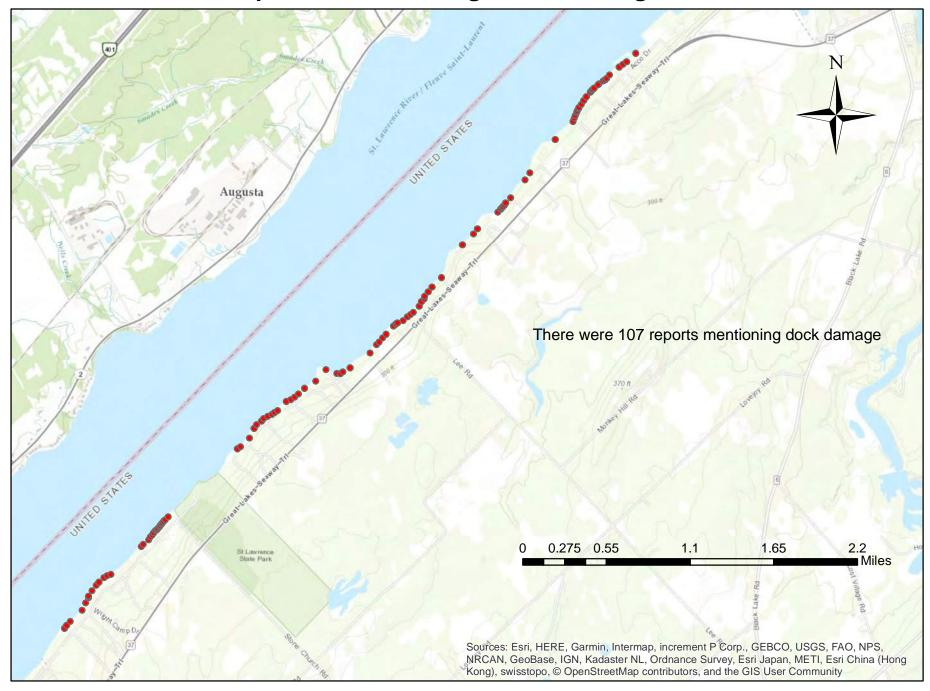
Flood Damage Reports 2017- Ogdensburg



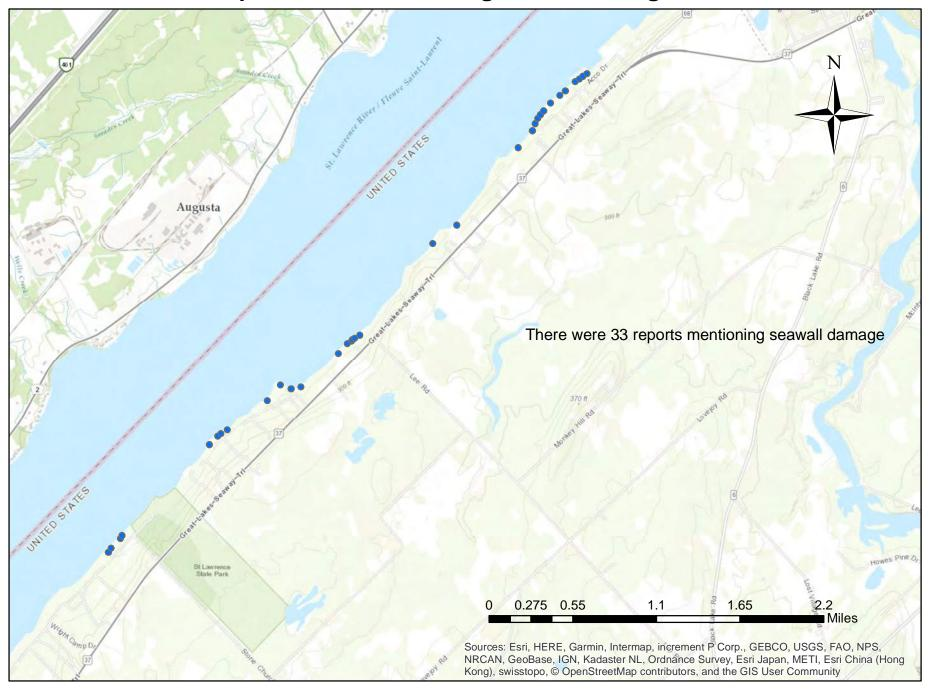
Debris Reports 2017- Oswegatchie



Reported Dock Damage 2017- Oswegatchie



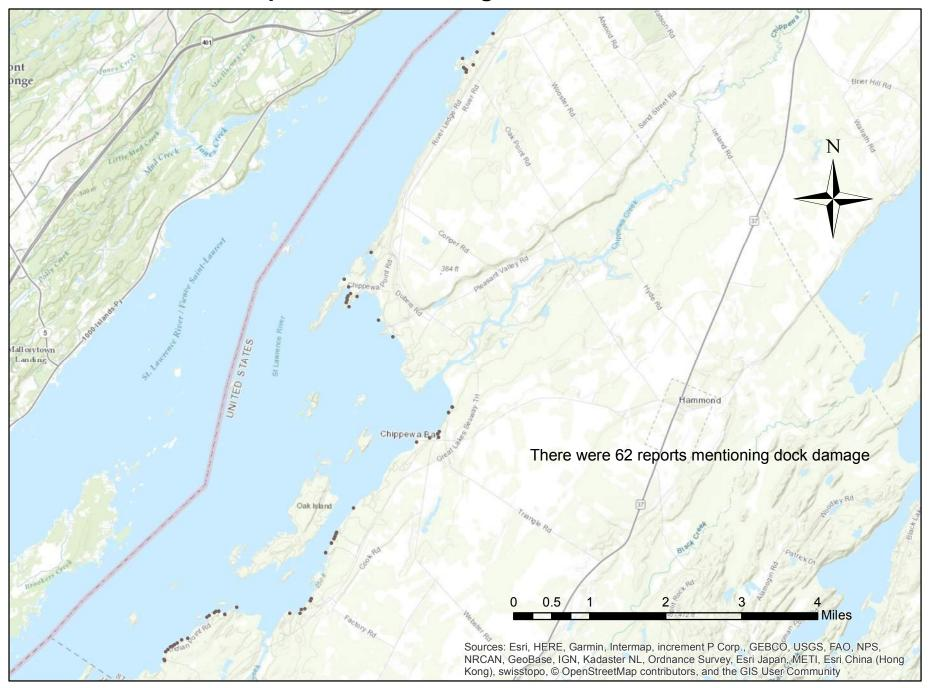
Reported Seawall Damage 2017- Oswegatchie



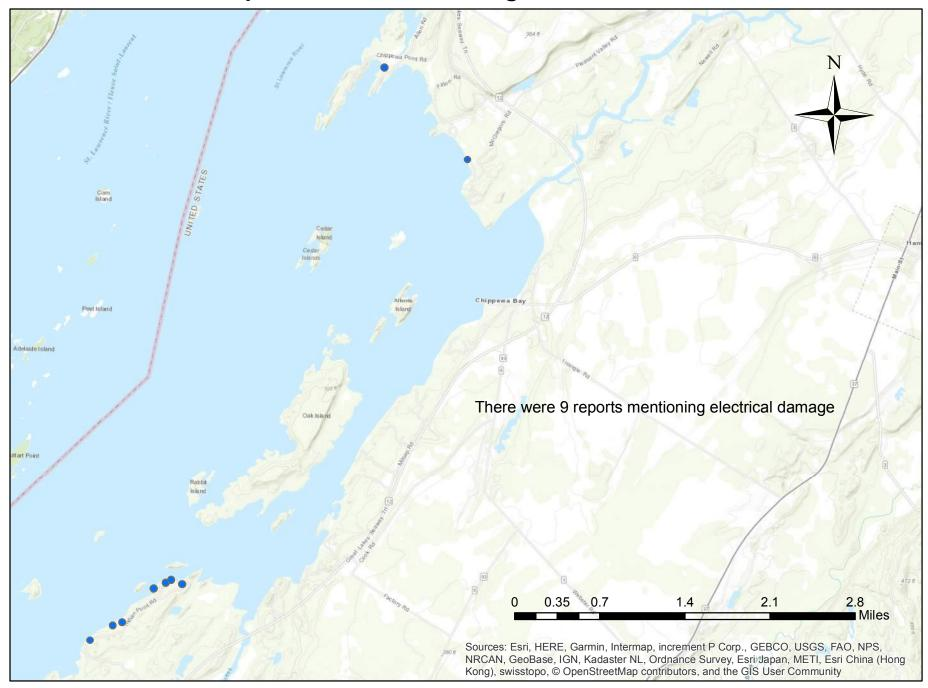
N UNITED STATES town ins There were 16 reports mentioning boathouse damage Oak Island Miles Sources: Esri, HERE, Garmin, Intermap, increment P Corp., GEBCO, USGS, FAO, NPS, NRCAN, GeoBase, IGN, Kadaster NL, Ordnance Survey, Esri Japan, METI, Esri China (Hong Kong), swisstopo, © OpenStreetMap contributors, and the GIS User Community

Reported Boathouse Damage 2017- Hammond

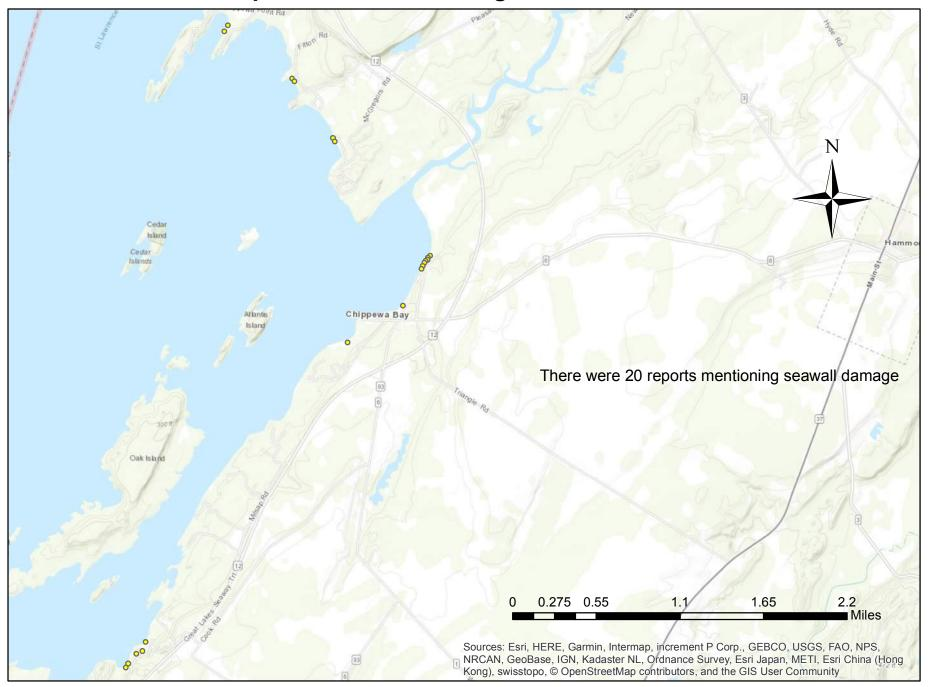
Reported Dock Damage 2017- Hammond



Reported Electrical Damage 2017- Hammond



Reported Seawall Damage 2017- Hammond

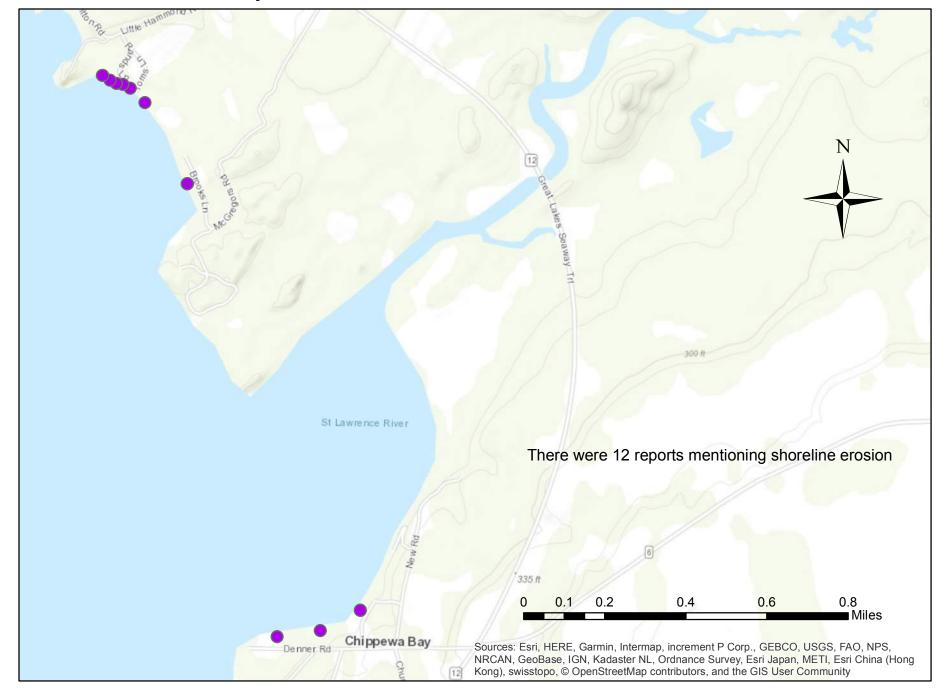


Brier Hill Rd Big Ist There were 7 reports mentioning septic damage UNITED STATES lammond Oak Island 0.5 Miles

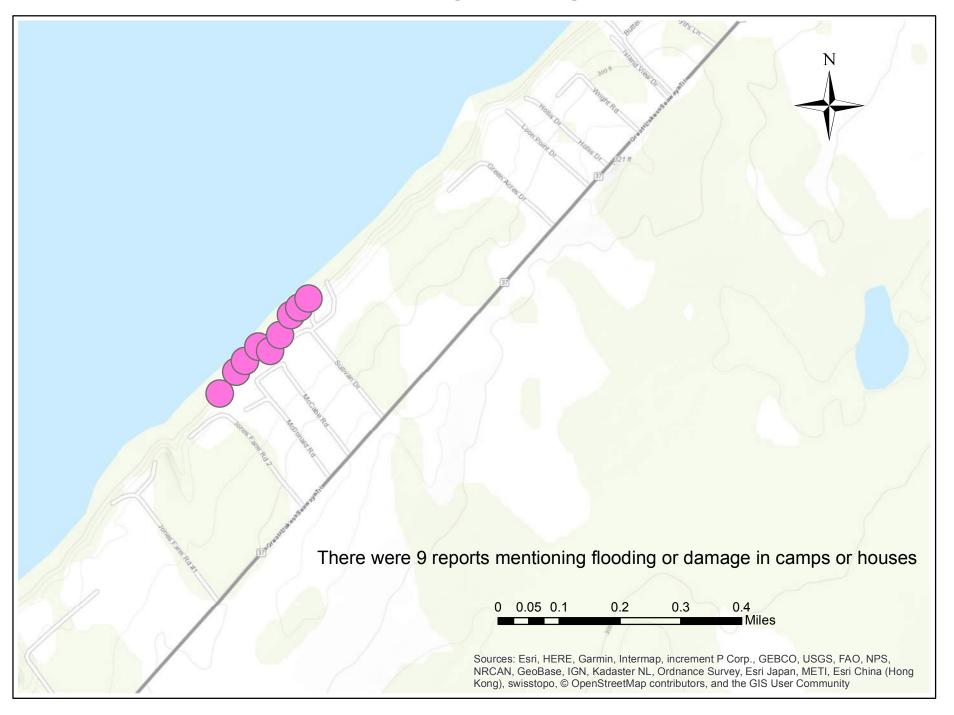
Reported Septic Damage 2017- Hammond

Sources: Esri, HERE, Garmin, Intermap, increment P Corp., GEBCO, USGS, FAO, NPS, NRCAN, GeoBase, IGN, Kadaster NL, Ordnance Survey, Esri Japan, METI, Esri China (Hong Kong), swisstopo, © OpenStreetMap contributors, and the GIS User Community

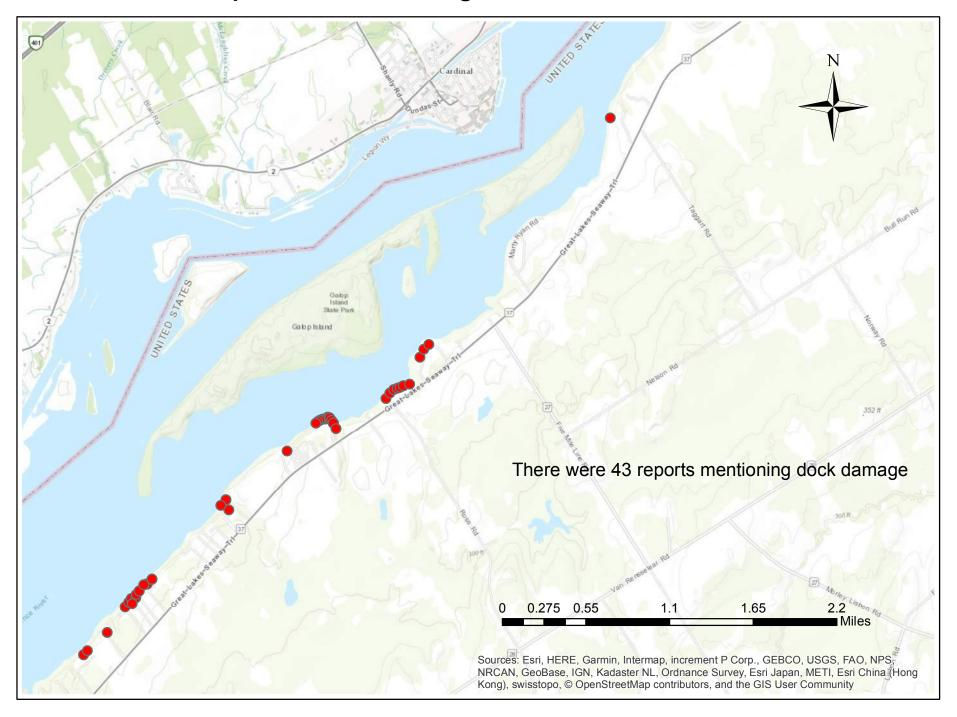
Reported Shoreline Erosion 2017- Hammond



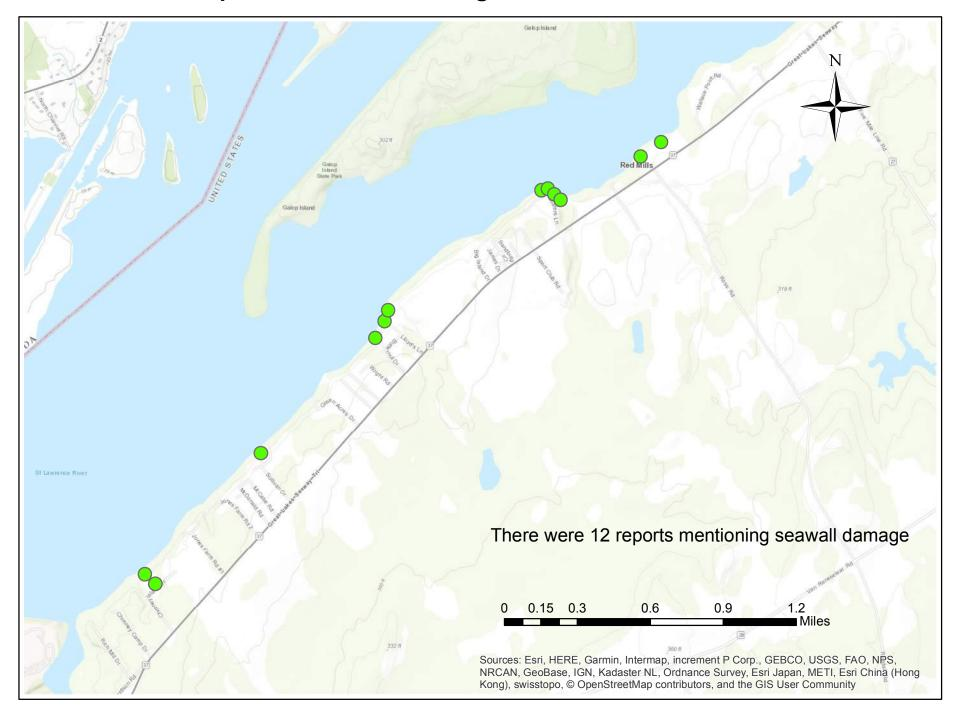
Reports of Camp/House Flooding or Damage 2017- Town of Lisbon



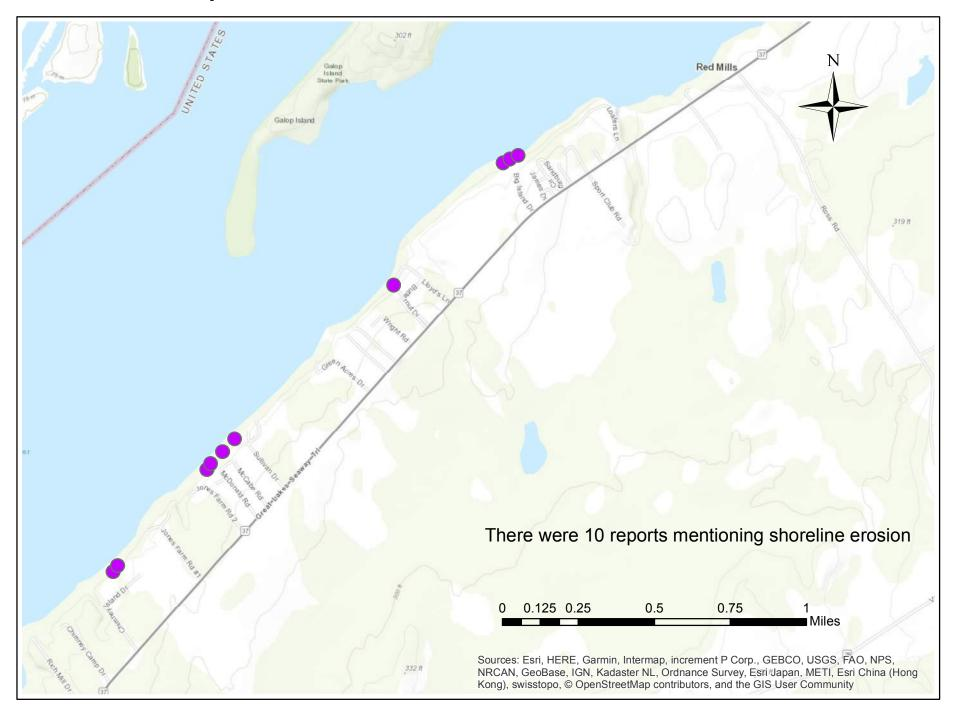
Reports of Dock Damage 2017- Town of Lisbon



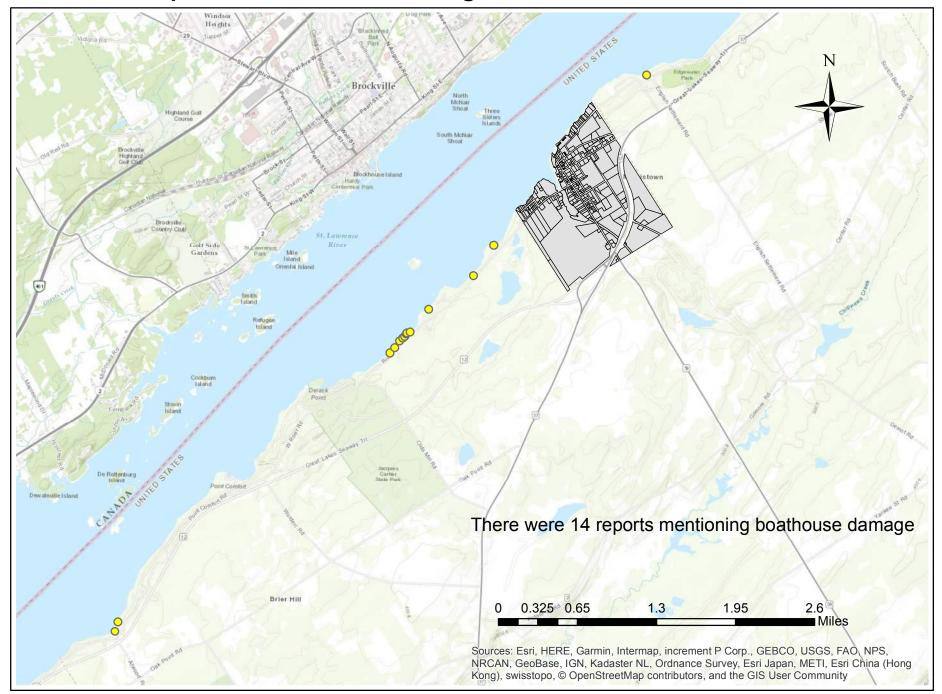
Reports of Seawall Damage 2017- Town of Lisbon



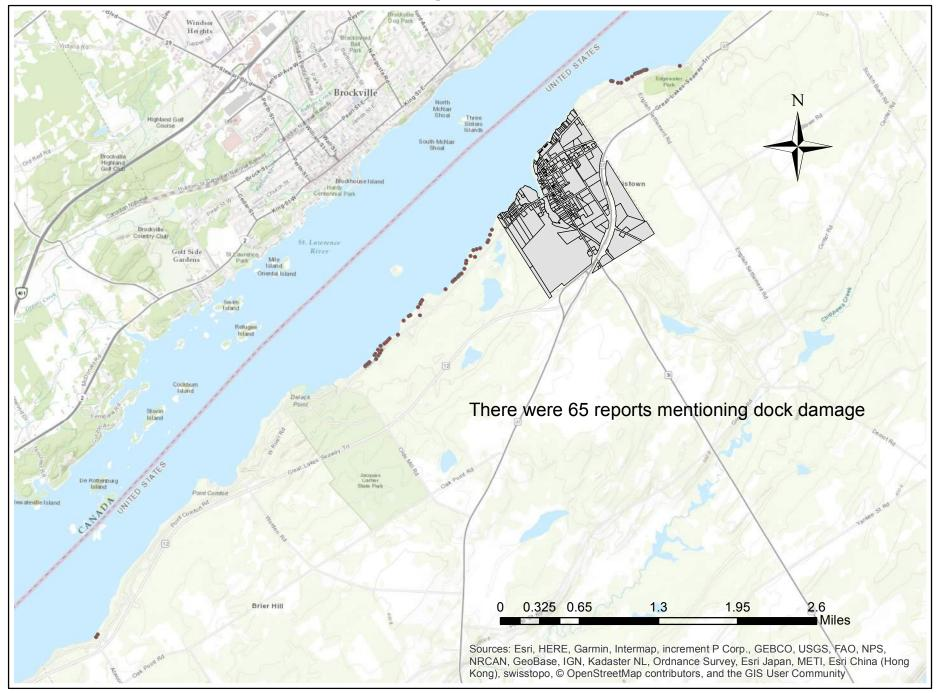
Reports of Shoreline Erosion 2017- Town of Lisbon



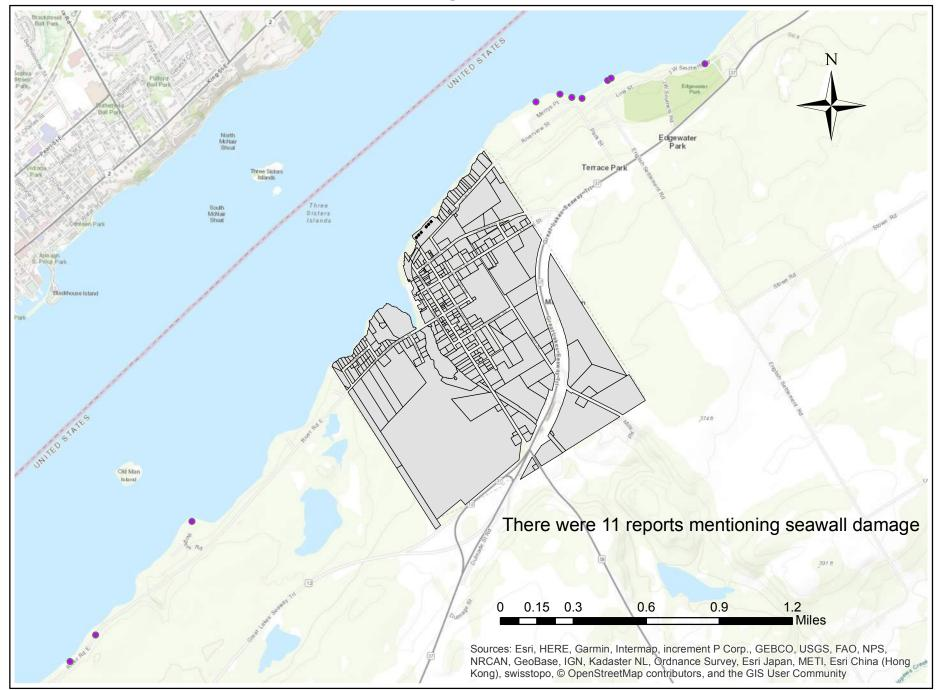
Reports of Boathouse Damage 2017- Town of Morristown



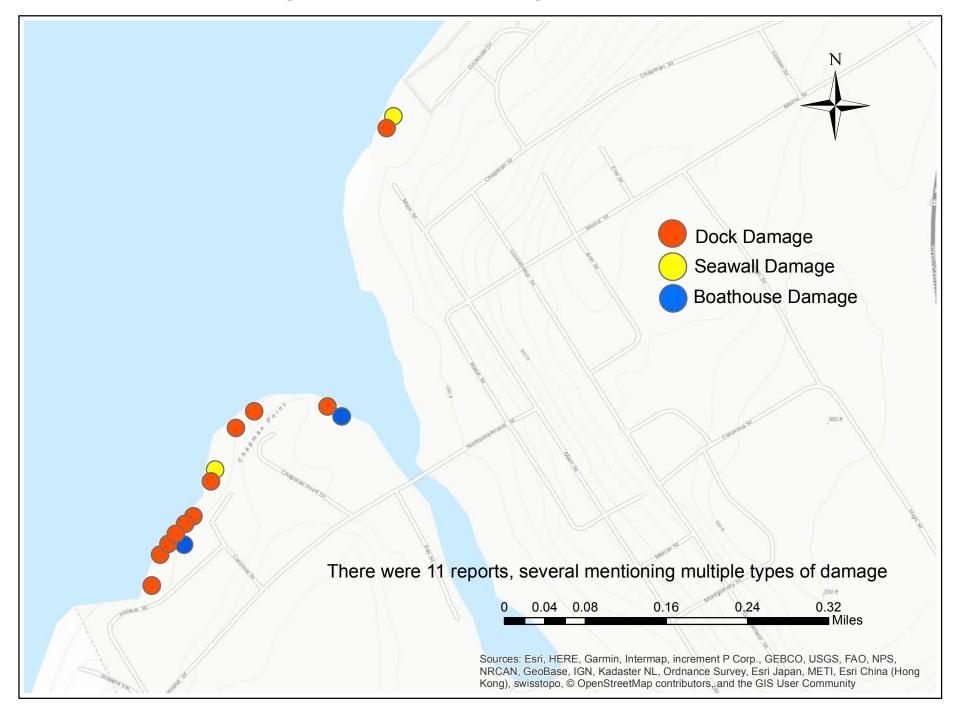
Reports of Dock Damage 2017- Town of Morristown



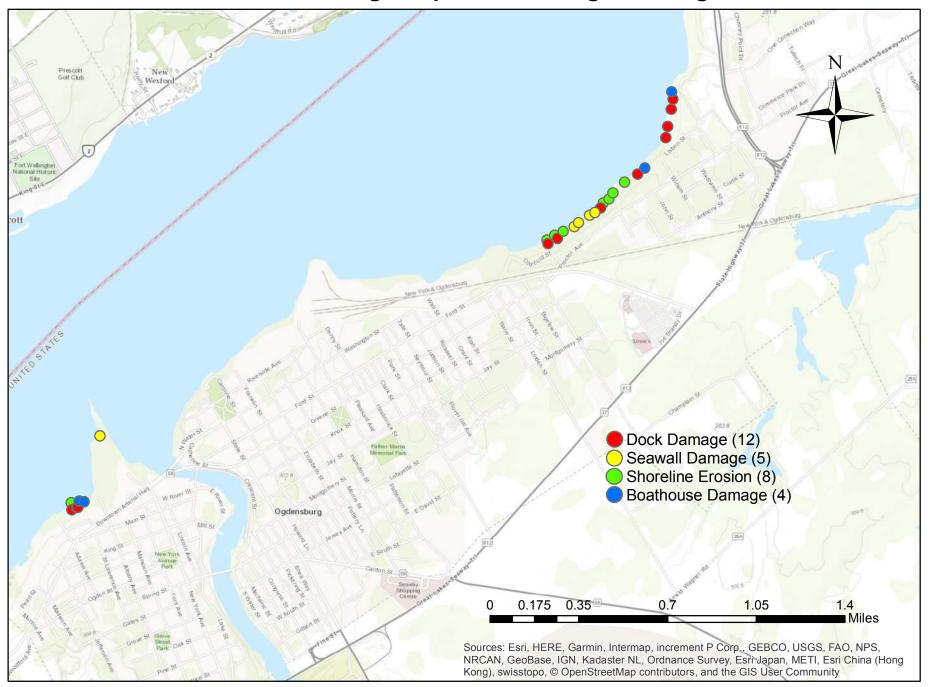
Reports of Seawall Damage 2017- Town of Morristown



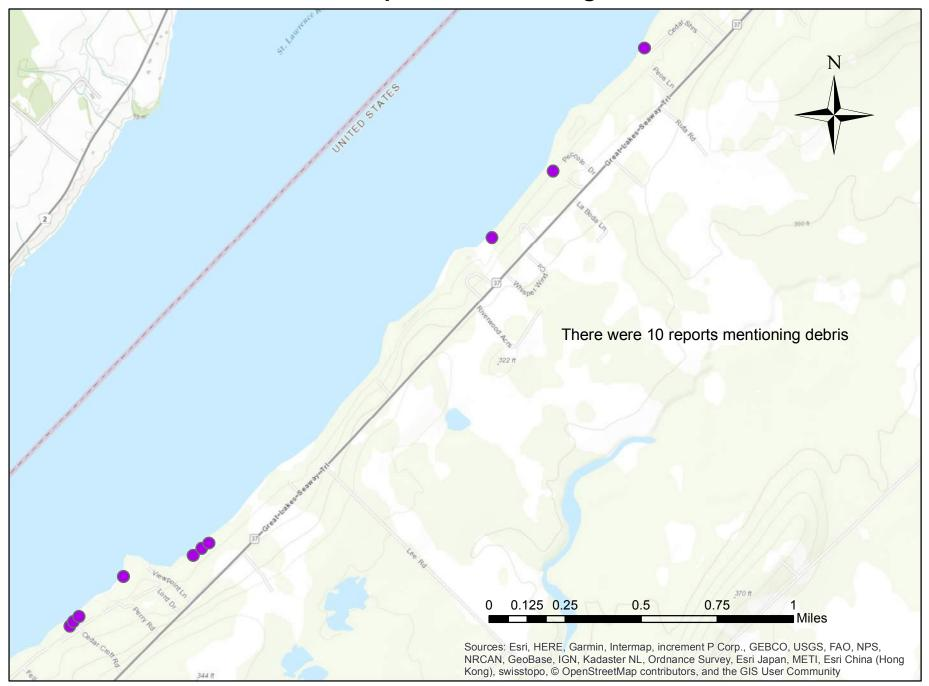
Damage Reports 2017- Village of Morristown



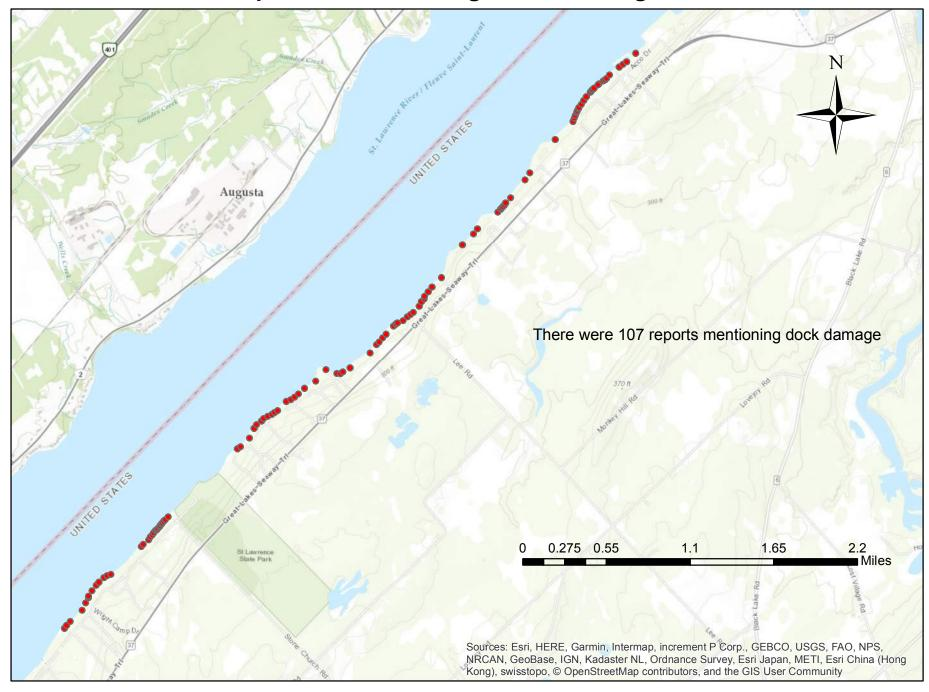
Flood Damage Reports 2017- Ogdensburg



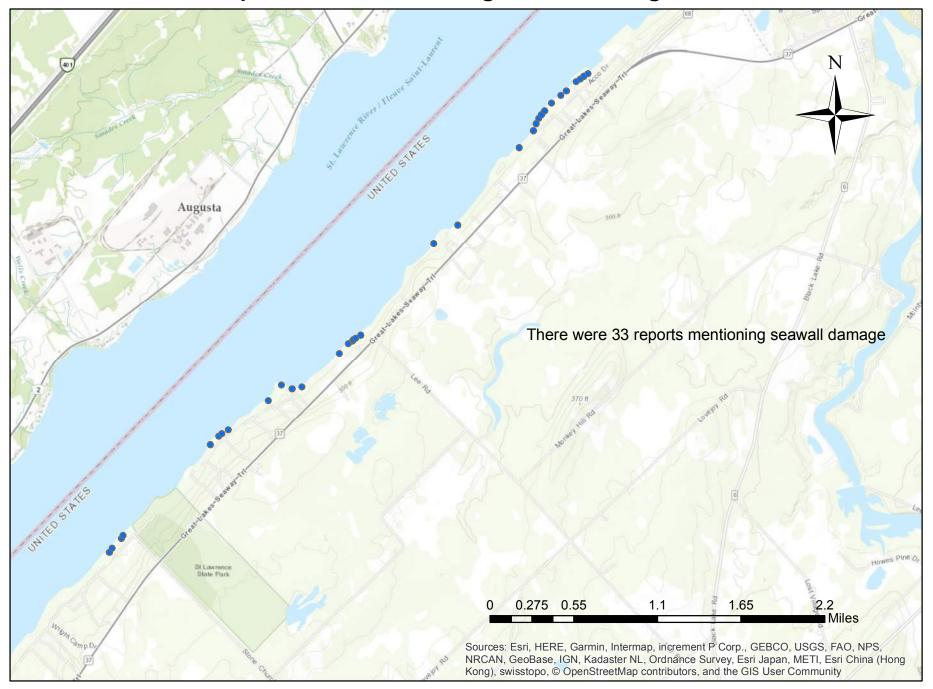
Debris Reports 2017- Oswegatchie



Reported Dock Damage 2017- Oswegatchie




Reported Seawall Damage 2017- Oswegatchie




N UNITED STATES town ins There were 16 reports mentioning boathouse damage Oak Island Miles Sources: Esri, HERE, Garmin, Intermap, increment P Corp., GEBCO, USGS, FAO, NPS, NRCAN, GeoBase, IGN, Kadaster NL, Ordnance Survey, Esri Japan, METI, Esri China (Hong Kong), swisstopo, © OpenStreetMap contributors, and the GIS User Community

Reported Boathouse Damage 2017- Hammond


Reported Dock Damage 2017- Hammond



Reported Electrical Damage 2017- Hammond



Reported Seawall Damage 2017- Hammond




Brier Hill Rd Big Ist There were 7 reports mentioning septic damage UNITED STATES lammond Oak Island 0.5 Miles


Reported Septic Damage 2017- Hammond

Sources: Esri, HERE, Garmin, Intermap, increment P Corp., GEBCO, USGS, FAO, NPS, NRCAN, GeoBase, IGN, Kadaster NL, Ordnance Survey, Esri Japan, METI, Esri China (Hong Kong), swisstopo, © OpenStreetMap contributors, and the GIS User Community


Reported Shoreline Erosion 2017- Hammond




Reports of Camp/House Flooding or Damage 2017- Town of Lisbon




Reports of Dock Damage 2017- Town of Lisbon




Reports of Seawall Damage 2017- Town of Lisbon




Reports of Shoreline Erosion 2017- Town of Lisbon




Reports of Boathouse Damage 2017- Town of Morristown




Reports of Dock Damage 2017- Town of Morristown




Reports of Seawall Damage 2017- Town of Morristown




Damage Reports 2017- Village of Morristown




Flood Damage Reports 2017- Ogdensburg




Debris Reports 2017- Oswegatchie



Reported Dock Damage 2017- Oswegatchie



Reported Seawall Damage 2017- Oswegatchie



Appendix B: Project Photographs



A naturally resilient shoreline example in Chippewa Bay



Vegetative Buffers and marsh areas support many valuable species as well as mitigating erosion



Residing along shorelines in flood risk areas requires adaptive building strategies to avoid damages



Elevating structures can be a method for mitigating flood damages



Naturally hard shorelines such as this one can be strategic building opportunities as they are able to resist much erosion



Accessory / noncritical infrastructure such as docks and boat garages are typically the assets for which the most damage is reported during a flood event



Preserving vegetation is critical to shoreline resiliency - this example shows a stone retaining wall designed around an existing tree to make use of its sturdy root system as part of the shoreline

Appendix C: Demographic Data, Land Use, and Zoning

GENERAL LAND USE MAP

Legend

RESIDENTIAL, VACANT AND COMERCIAL

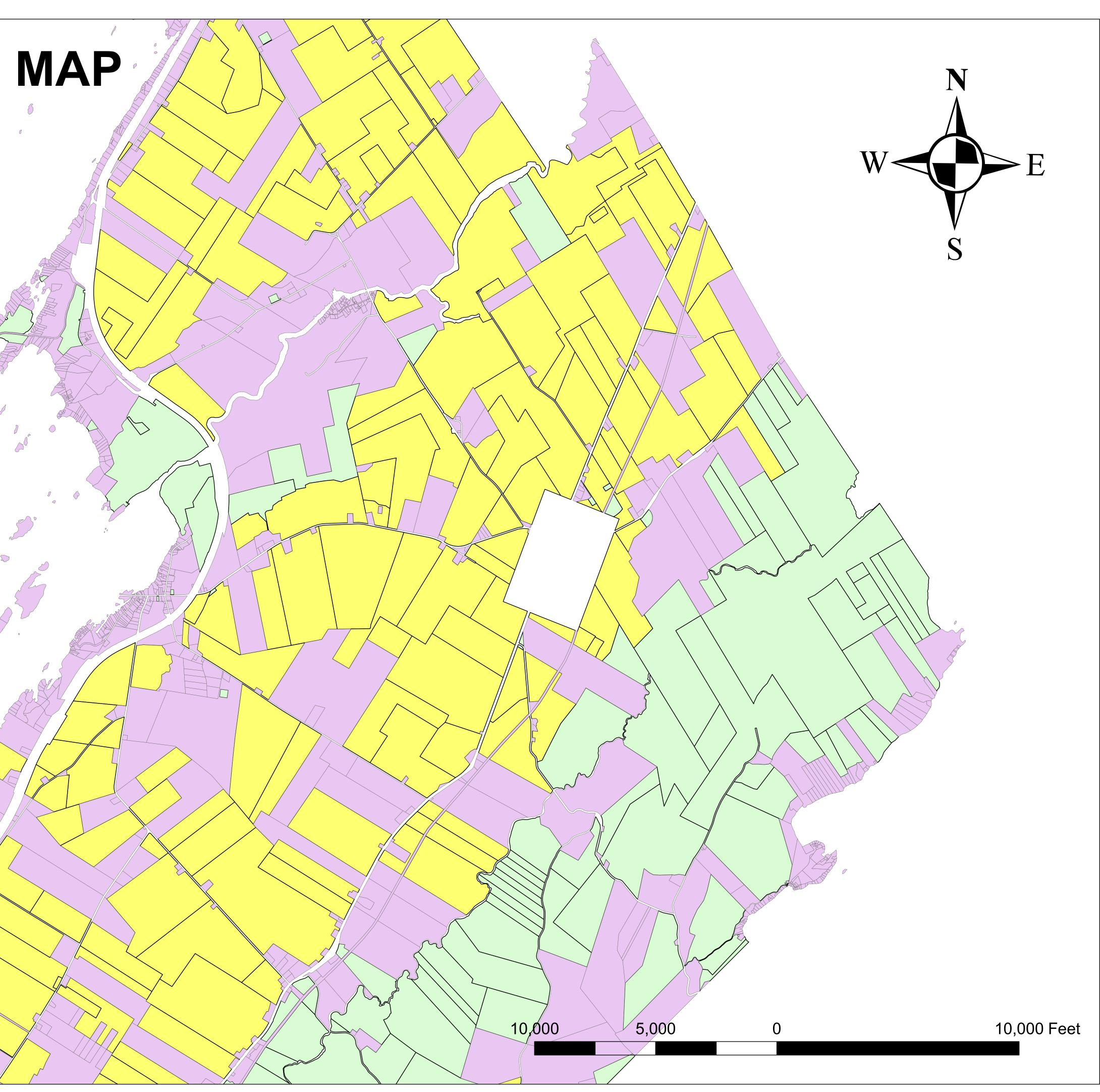
(m)

 \mathcal{C}^{2}

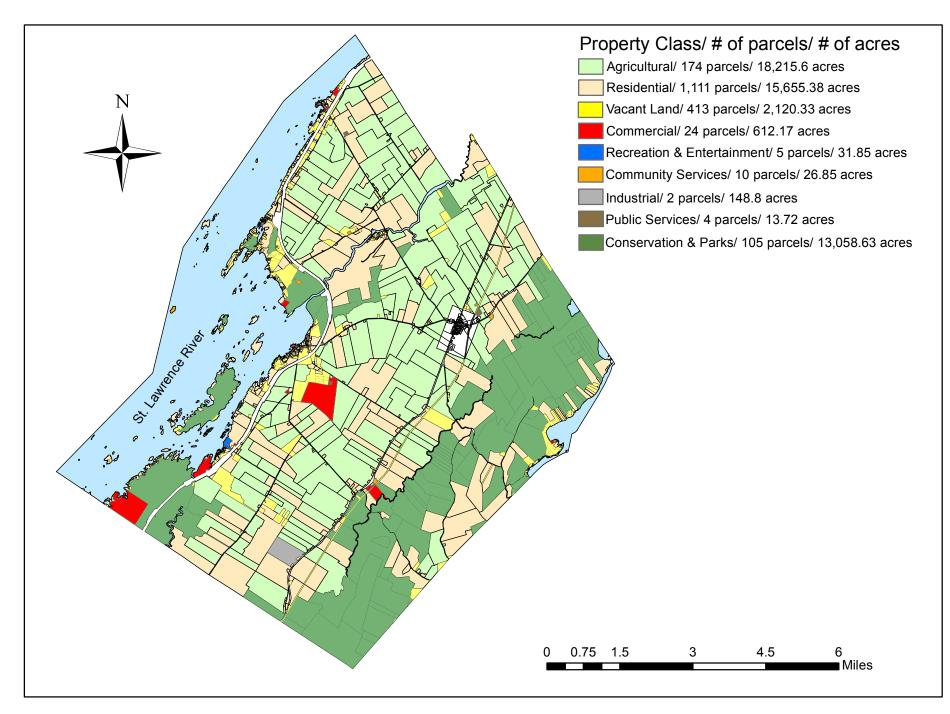
AGRICULTURAL

PUBLIC LANDS

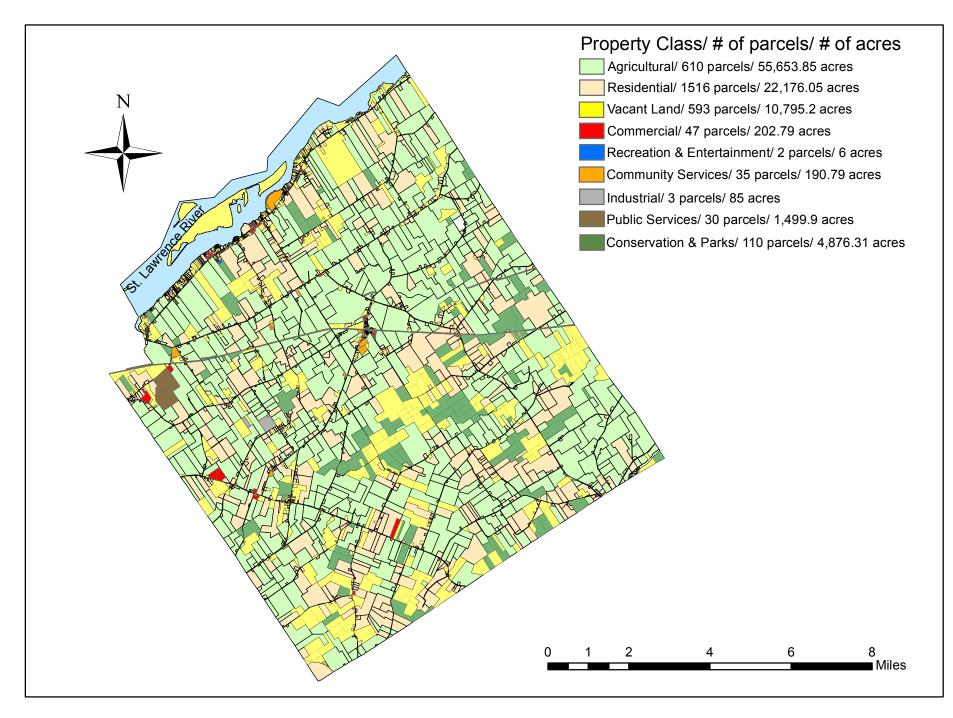
\$

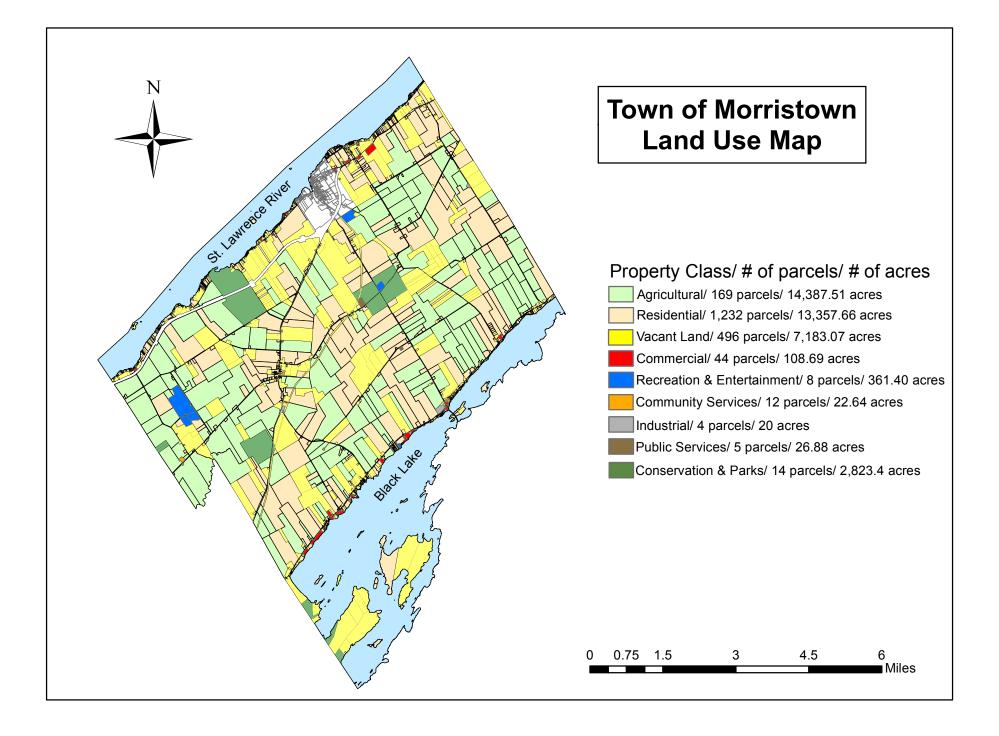


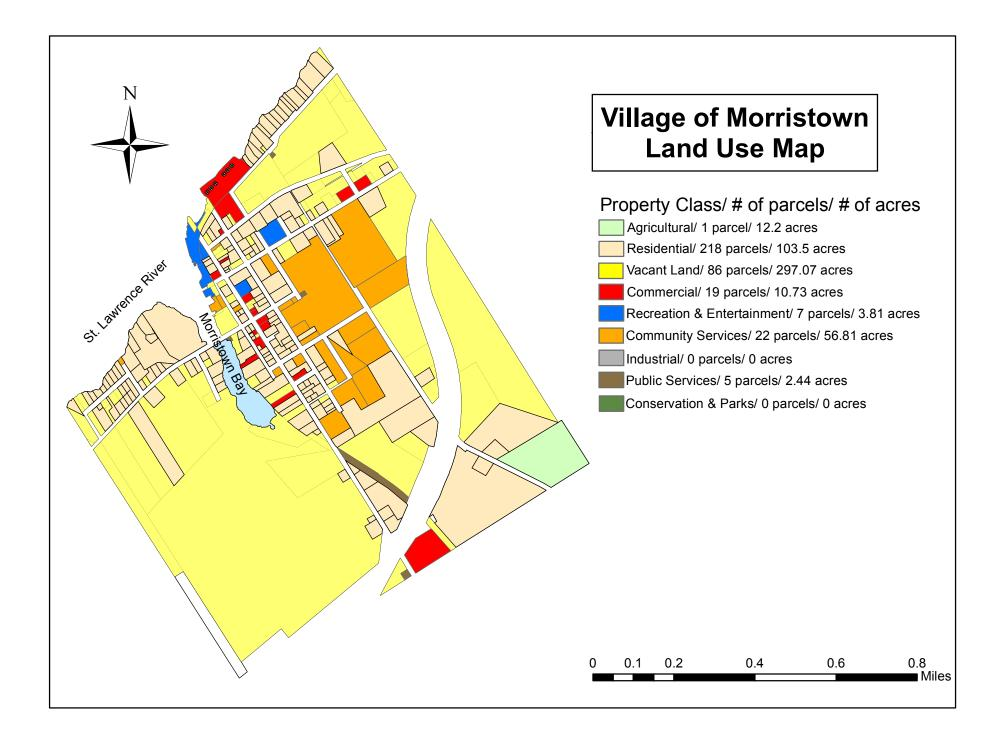
Town of Hammond Land Use Map



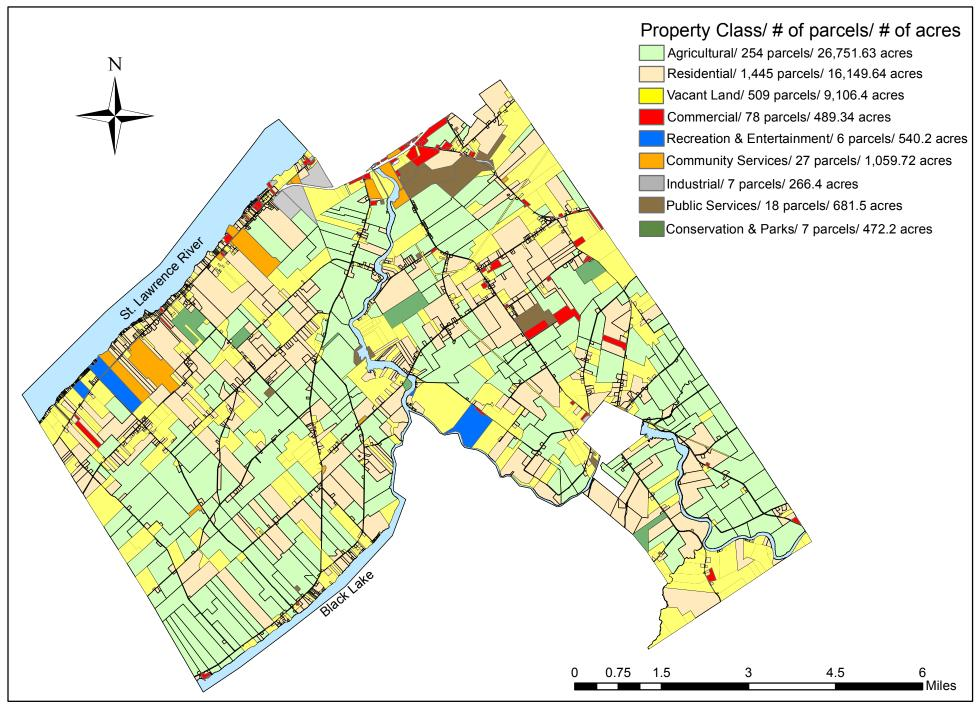
Town of Lisbon Land Use Map



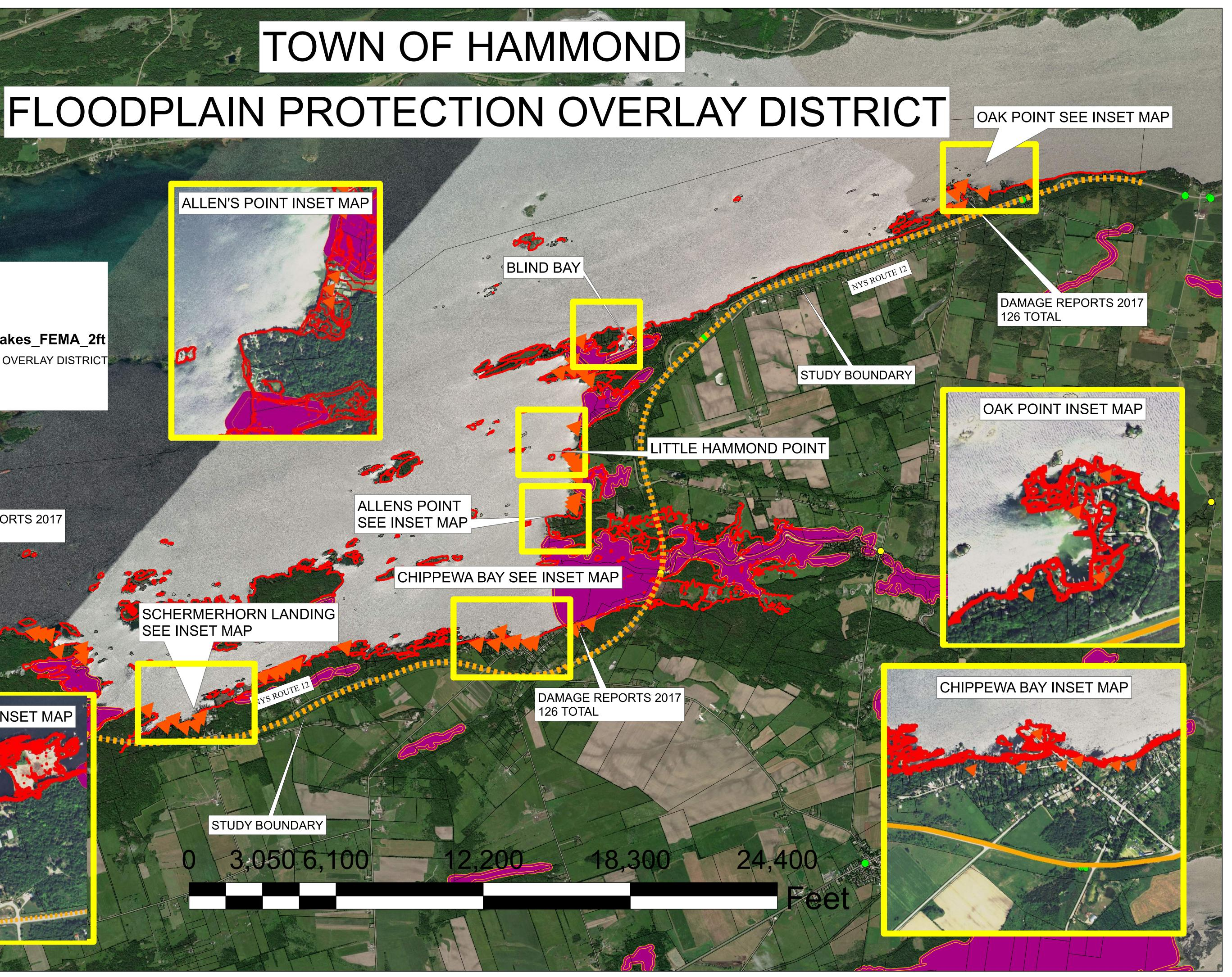




Town of Oswgatchie Land Use Map



Appendix D: Floodplain Protection Overlay Districts



Legend

- LargeCulverts_May2016
- Bridges_May2016 \bigcirc

Town_Hammond_Contours_GreatLakes_FEMA_2ft

- LIMITS OF FLOODPLAIN PROTECTION OVERLAY DISTRICT
- NYS Wetlands with 100 ft protection zone
- DAMAGE REPORTS 2017

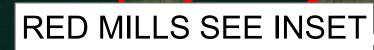
DAMAGES REPORTS 2017 126 TOTAL

SCHERMERHORN LANDING INSET MAP

TOWN OF LISBON

FLOODPLAIN PROTECTION OVERLAY DISTRICT





MYSROUTE 31 DAMAGE REMORTS 2017 74 TOTAL

STUDY BOUNDARY

LISBON BEACH SEE INSET

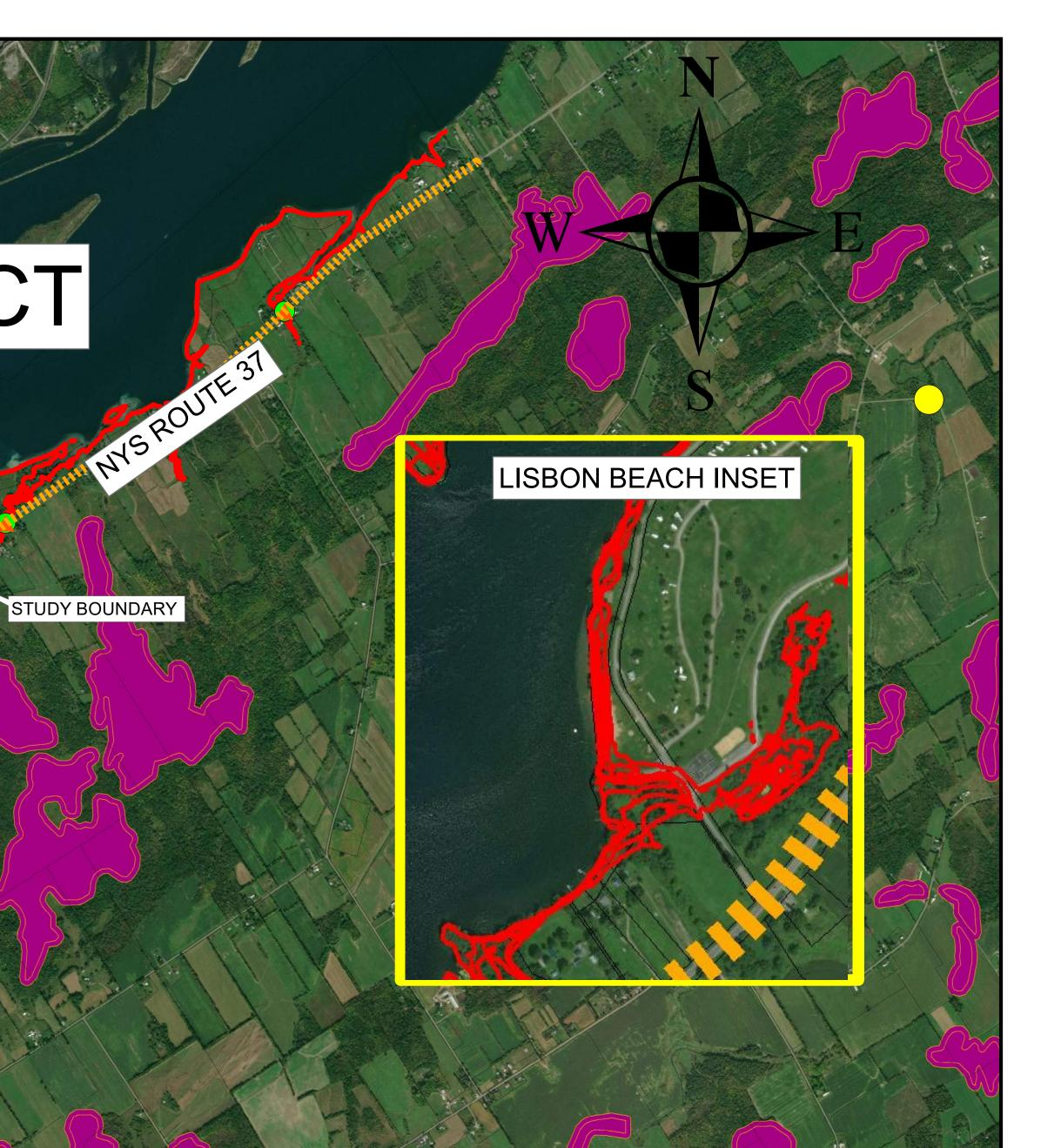
DAMAGE REPORTS 2017 74 TOTAL

()


ORD

R





Legend



0 2,1004,200

DAMAGE REPORTS 2017

8,400

LargeCulverts_May2016

Bridges_May2016

Town_Lisbon_Contours_GreatLakes_FEMA_2ft LIMITS OF FLOODPLAIN PROTECTION OVERLAY DISTRICT NYS Wetlands with 100 ft protection zone

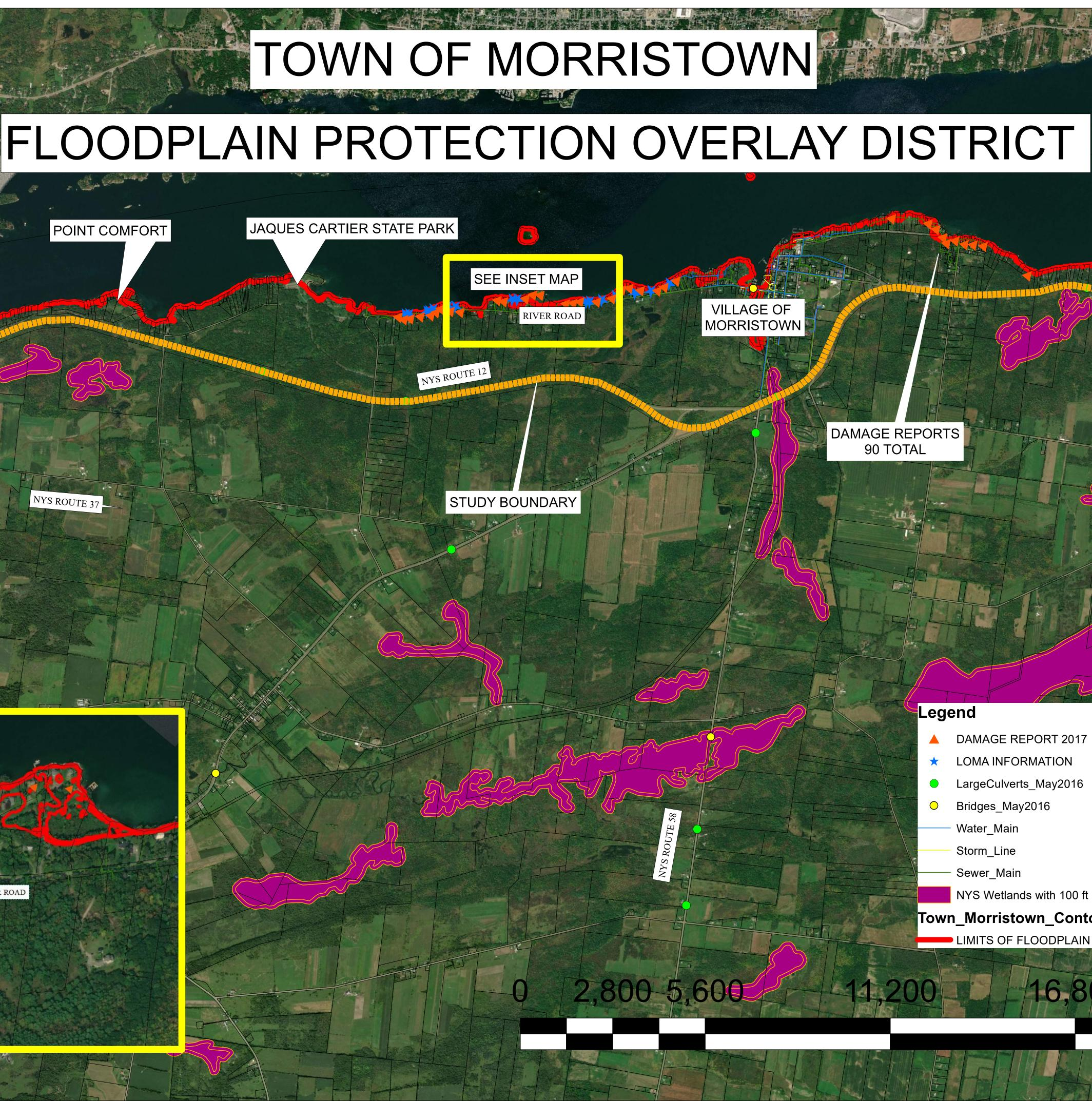
12,600

Feet

POINT COMFORT

NYS ROUTE 37





BROOKS POINT

Feet

LOMA INFORMATION

DAMAGE REPORTS 90 TOTAL

Legend

- A DAMAGE REPORT 2017
- LOMA INFORMATION \star
- LargeCulverts_May2016
- O Bridges_May2016
- Water_Main
- Storm_Line
- Sewer_Main
- NYS Wetlands with 100 ft protection zone

16.800

Town_Morristown_Contours_GreatLakes_FEMA_2ft LIMITS OF FLOODPLAIN PROTECTION OVERLAY DISTRICT

LOMA INFORMATION

ST LAWRENCE PARK

Legend

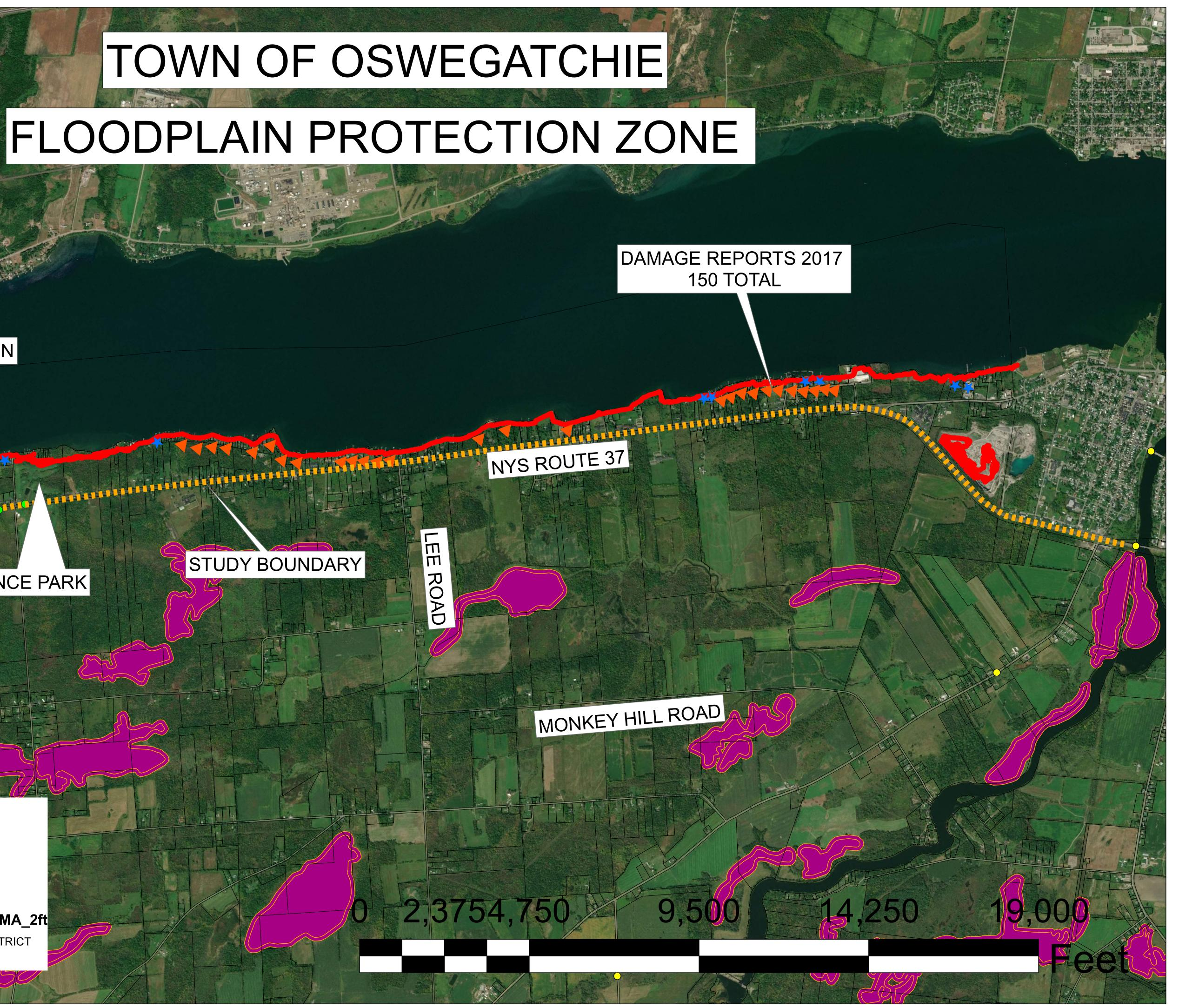
- LOMA INFORMATION \star
- DAMAGE REPORTS 2017

THE REAL PROPERTY OF THE PARTY

- LargeCulverts_May2016
- Bridges_May2016 \bigcirc

Town_Oswegatchie_Contours_GreatLakes_FEMA_2ft

- LIMITS OF FLOODPLAIN PROTECTION OVERLAY DISTRICT
- NYS Wetlands with 100 ft protection zone



VILLAGE OF MORRISTOWN FLOODPLAIN PROTECTION ZONE

DAMAGE REPORTS 2017

WATER TREATMENT PLANT AND INTAKE

2,850

3,800

Feet

475 950

1,900

LOMA INFORMATION

WASTEWATER OUTFALL

MORRIS STREET



- A DAMAGE REPORTS 2017
- ★ LOMA INFORMATION
- LargeCulverts_May2016
- Bridges_May2016
- Water_Main
- Storm_Line
- Sewer_Main
- NYS Wetlands with 100 ft protection zone

Town_Morristown_Contours_GreatLakes_FEMA_2ft

LIMITS OF FLOODPLAIN PROTECTION OVERLAY DISTRICT